Article DOI: https://doi.org/10.37284/eajfa.6.1.1044



**Original Article** 

# Distribution, Conservation Status and Effects of Threats on Relative Abundance of Warburgia ugandensis Tree Species. A Case Study of Katimok Forest Reserve, Kenya

Dub Isacko Dokata<sup>1\*</sup>, Benson Kamau Mburu<sup>2</sup>, Geoffrey Mugo Macharia<sup>1</sup>, Simon Kosgey Choge<sup>3</sup>, Samson Okoth Ojunga<sup>4</sup> & Basil Okoth Kaudo<sup>5</sup>

<sup>1</sup>Kenyatta University, P. O. Box 43844-00100, Nairobi, Kenya.

<sup>2</sup> Mama Ngina University College, P. O. Box 444-01030, Gatundu, Kenya.

<sup>3</sup> Kenya Forestry Research Institute, P. O. Box 57-30403, Marigat, Kenya.

<sup>4</sup> Kenya Forestry Research Institute, P. O. Box 5199-40108, Kisumu, Kenya.

<sup>5</sup> Kenya Forestry Research Institute, P. O. Box 53-30500 Lodwar-Turkana, Kenya

\* Author for Correspondence ORCID: https://orcid.org/0000-0002-6866-8168; email: isackodoka@gmail.com.

## Article DOI: https://doi.org/10.37284/eajfa.6.1.1044

# Date Published: ABSTRACT

Forest ecosystems provide livelihood opportunities such as medicines, 11 January 2023 fuelwood, timber, cash income and a reliable supply of groundwater. However, encroachment of forests by human settlement adjacent to conservation areas is Keywords: associated with overharvesting of forest resources and uncontrolled livestock grazing leading to the destruction and disappearance of useful plant species in Warburgia forest ecosystems which can significantly affect both biodiversity integrity and Ugandensis, ecological functioning. Therefore, this study aimed to investigate the distribution, conservation status, and effects of threats on the relative Abundance, abundance of Warburgia ugandensis in Katimok Forest Reserve, Baringo Indicators of Threat, County in Kenya. Data collection was done using transect lines and quadrat methods. The data on the relative abundance of Warburgia ugandensis and Debarking, indicators of threat were collected from quadrats and sub-quadrats located at Conservation. 50 m, 350 m and 650 m from the forest edge. In addition, other measures of tree growth such as diameter at breast height (DBH) and heights of mature trees in the study blocks were made. One-way ANOVA was used to analyse the relative abundance of Warburgia ugandensis, indicators of threat and growth parameters. Pearson correlation results revealed a significant relationship between debarked and mature Warburgia ugandensis (r = 0.95; df=2, P=0.019), grazing intensities, and number of seedlings/saplings (r = 0.96; df=2, P=0.017) and other indicators of threats (stumps, defoliated leaves, broken twigs/branches) and the abundance of Warburgia ugandensis (r = 0.97; df=2, p=0.015). Therefore, there is an urgent need to map out the distribution of Warburgia ugandensis in the whole country to know where it is abundant in order to draw a national conservation and management plan for the tree species.

Article DOI: https://doi.org/10.37284/eajfa.6.1.1044

## APA CITATION

Dokata, D. I., Mburu, B. K., Macharia, G. M., Choge, S. K., Ojunga, S. O. & Kaudo, B. O. (2023). Distribution, Conservation Status and Effects of Threats on Relative Abundance of Warburgia ugandensis Tree Species. A Case Study of Katimok Forest Reserve, Kenya *East African Journal of Forestry and Agroforestry*, *6*(1), 1-17. https://doi.org/10.37284/eajfa.6.1.1044

### CHICAGO CITATION

Dokata, Dub Isacko, Benson Kamau Mburu, Geoffrey Mugo Macharia, Simon Kosgey Choge, Samson Okoth Ojunga and Basil Okoth Kaudo. 2023. "Distribution, Conservation Status and Effects of Threats on Relative Abundance of Warburgia ugandensis Tree Species. A Case Study of Katimok Forest Reserve, Kenya". *East African Journal of Forestry and Agroforestry* 6 (1), 1-17. https://doi.org/10.37284/eajfa.6.1.1044

## HARVARD CITATION

Dokata, D. I., Mburu, B. K., Macharia, G. M., Choge, S. K., Ojunga, S. O. & Kaudo, B. O. (2023), "Distribution, Conservation Status and Effects of Threats on Relative Abundance of Warburgia ugandensis Tree Species. A Case Study of Katimok Forest Reserve, Kenya", *East African Journal of Forestry and Agroforestry*, 6(1), pp. 1-17. doi: 10.37284/eajfa.6.1.1044.

## **IEEE CITATION**

D. I., Dokata, B. K., Mburu, G. M., Macharia, S. K., Choge, S. O., Ojunga, & B. O., Kaudo, "Distribution, Conservation Status and Effects of Threats on Relative Abundance of Warburgia ugandensis Tree Species. A Case Study of Katimok Forest Reserve, Kenya", *EAJFA*, vol. 6, no. 1, pp. 1-17, Jan. 2023.

#### MLA CITATION

Dokata, Dub Isacko, Benson Kamau Mburu, Geoffrey Mugo Macharia, Simon Kosgey Choge, Samson Okoth Ojunga & Basil Okoth Kaudo. "Distribution, Conservation Status and Effects of Threats on Relative Abundance of Warburgia ugandensis Tree Species. A Case Study of Katimok Forest Reserve, Kenya". *East African Journal of Forestry and Agroforestry*, Vol. 6, no. 1, Jan. 2023, pp. 1-17, doi:10.37284/eajfa.6.1.1044

## **INTRODUCTION**

Across the globe, there are tens of thousands of medicinal plants among them being Warburgia ugandensis (Sprague) (Marrelli, 2021). The species is indigenous to the African continent and specific countries where the wealth of these species are found include South Africa, the Democratic Republic of Congo, Kenya, Uganda, Ethiopia, and Tanzania (Denis et al., 2018). In Kenya, the species naturally occurs largely in North Rift (Baringo, Nandi, Elgevo Marakwet, West Pokot, Transzoia Counties, among others) and Central (Nairobi, Kiambu, and Muranga) parts of the country (Denis et al., 2018). It is commonly known as the East African greenheart or Pepper-bark tree and belongs to the family Canellaceae. Warburgia ugandensis, one among 16 known species in the family, is a perennial evergreen and single-stem aromatic tree. The species is one of the rare, high-value tree species with its parts used in herbal medicine (Abuto et al., 2018). According to the usefulness and sustainability of human use, the species is rated second among the top priority tree species in Kenya (Muchugi et al., 2012).

As a high-value medicinal tree species, Warburgia ugandensis has a wide range of anti-microbial activities (Maobe et al., 2013). Some parts of the tree species, specifically stem barks and leaves are used in the management of many disorders and protect against health conditions such as cough, cold, respiratory and odontological ailments among many communities in Kenya (Maroyi, 2014). Apart from using the species for the treatment of diseases, there are other expansive uses ranging from harvesting as livestock feeds, timber, poles, and firewood. These wide ranges of uses have significantly decimated the tree population (Abuto et al., 2018). Besides, human-induced factors such as cutting trees to pave the way for settlement, climate change, livestock grazing and urbanisation have also drastically reduced the population of trees in Kenya (Hosonuma et al., 2012). In particular, the influence of grazing on plant diversity patterns is dictated by climate. Ecosystems with low precipitation levels and high temperatures are severely affected by grazing, which damages soil characteristics (increased erosion, decreased water infiltration), decreasing already little diversity of plant species, while in the ecosystem with low

2 | This work is licensed under a Creative Commons Attribution 4.0 International License.

Article DOI: https://doi.org/10.37284/eajfa.6.1.1044

abiotic stress, grazing may stimulates the growth of plants diversity (Centeri, 2022; Teague & Barnes, 2017). However, heavy grazing in forest ecosystems continues to change floristic composition from palatable seedlings, saplings, grasses and sedges to less palatable forbs, either by livestock trampling or browsing on the vegetation (Kikoti & Mligo, 2015). This has worried conservationists (Shanley & Luz, 2003)), that most of the medicinal plants valued for their useful parts such as those widely extracted for their stems or bark face the risk of becoming extinct. Despite these alarming threats to the survival of these medicinal plant species, there are no or little existing conservation plans (Painuli *et al.*, 2021).

Threats facing the existence of important plant species such as Warburgia ugandensis are due to procedures of collecting plant materials, a wide spectrum of uses and the unsustainability of harvesting (Williams et al., 2013). For instance, debarking is detrimental to the tree species as it allows free passage of pathogens and interrupts the transportation of food materials through vascular cambium, and can result in the death of the tree (Gauthier et al., 2015). Debarking removes thick protective stem bark, easing the digestibility of vascular cambium, phloem and xylem by pathogenic organisms (fungi, bacteria) and insects (Gauthier et al., 2015). Studies on the effects of debarking on the regrowth of bark and survival of medicinal tree species show that, in most cases, bark recovery is most unlikely, with chances of death being very high (Mohammed et al., 2022). Generally, unsustainable harvesting of tree species threatens the genetic diversity of both the ex-situ and *in-situ* population of the plant (Wang, 2020). Thus, since most of the previous studies are largely on how important plant species such as Warburgia ugandensis are exploited bv traditional communities in Kenya, localised assessment of distribution, conservation status and effects of threat on the relative abundance of Warburgia ugandensis remains underexplored (Maobe et al., 2013; Maroyi, 2014). Therefore, this study aimed to provide well-grounded information on the relative abundance of Warburgia ugandensis, its threats in the natural habitats and the effects of these threats on the relative abundance of the species at Katimok Forest Reserve, Baringo County in Kenya.

## MATERIALS AND METHODS

## **Study Area**

This study was conducted within four forest blocks adjacent to human settlements of the Katimok forest ecosystem in Baringo County, Kenya. Katimok Forest consists of several separate forest blocks of different sizes and varying in altitude (Figure 1). The forest Reserve was gazetted in 1949 and it is currently being managed by Baringo County Government (Jebiwott et al., 2020). The elevation of the forest ranges between 2162 m and 2288 m above sea level and it is one of the largest blocks of the larger Kabarnet Forest covering 1,956.59 ha and lies on latitude 00° 61'N - 00° 38'N and longitude 35° 26'E - 35° 48'E. Katimok Forest Reserve receives an annual rainfall of about 1000-1500 mm and mean annual temperatures ranging from a minimum of 10 °C and a maximum of 30 °C (Ednah et al., 2018).

Article DOI: https://doi.org/10.37284/eajfa.6.1.1044

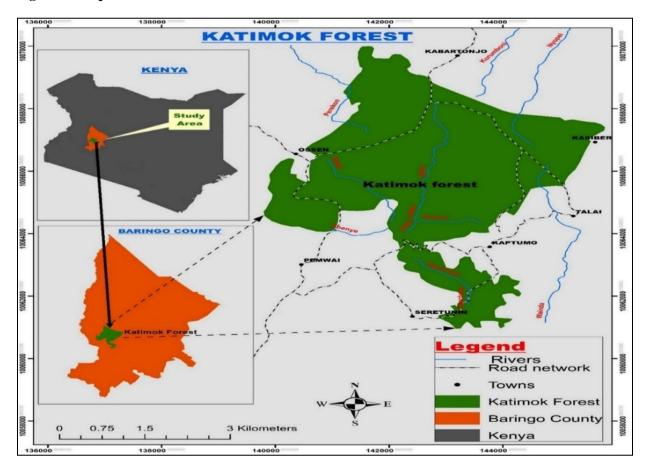


Figure 1: Map of Katimok Forest reserve

The main tree species in Katimok Forest Reserve were Vitex keniensis (Turrill), Olea africana (subspecies europaea), Syzygium guineense (Bambara: Kokisa), Prunus africana (Hook f.) Kalkman and Osyris tenuifolia (Monodora tenuifolia Benth) (Jebiwott et al., 2020). There were exotic plantations in Katimok Forest Reserve that comprised tree species such as Pinus patula (schiede ex schltdl. & Cham), Eucalyptus saligna var. protrusa (Blakely & McKie), Grevillea robusta (A. Cunn. ex R.Br.) and Cupressus lustanica (C. lindlevi) (Jebiwott et al., 2020). There were exotic plantations in Katimok Forest Reserve that comprised tree species such as Pinus patula (schiede ex schltdl. & Cham), Eucalyptus saligna var. protrusa (Blakely & McKie), Grevillea robusta (A. Cunn. ex R.Br.) and Cupressus lustanica (C. lindleyi) (Jebiwott et al., 2020). The exotic plantations were established in the early 1970s as reforestation measures after the eviction of illegal settlers. Katimok Forest Reserve is a habitat for wildlife such as the helmeted Guinea fowl (*Numida meleagris*), Angola colobus (*Colobus angolensis*), Kirk's dik-dik (*Madoqua kirkii*), Cape hare (*Lepus capensis*), Olive baboon (*Papio anubis*) and common quail (*Coturnix coturnix*) (Jebiwott *et al.*, 2016).

Soil types and distribution in Katimok Forest Reserve and surrounding areas are greatly influenced by the topography. Steep slopes within the forest have well-developed soils from volcanic rocks. The soils in steep slopes have deep to shallow depths with the bedrock being either basaltic or pyroclastic (Ednah *et al.*, 2018). Due to extreme weather conditions in the area, the soils weather creates sandy, dark or clay loam soils. The colour of the soils in Katimok Forest Reserve varies from red

Article DOI: https://doi.org/10.37284/eajfa.6.1.1044

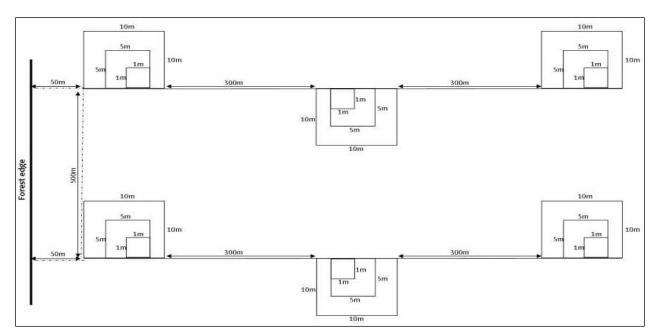
to brown depending on the mineral contents. However, the soil type in the study blocks of the forest remained largely the same. Soils in the forest and its neighbouring areas are fertile, supporting the cultivation of maise, beans, millet, and sorghum. Other agricultural practices in the area included the rearing of cattle, sheep, goats and beekeeping. The main streams that flow from Katimok Forest Reserve are Jaban, Perekon and Goisoi.

## **Data Collection**

A preliminary survey was conducted to establish the section of the forest blocks where *Warburgia ugandensis* populations were located as well as the proximity of human settlement to the forest reserve. A preliminary survey aids in acquiring better data, use time and other resources efficiently and effectively (Khuc, 2021). This was followed by an ecological survey entailing the use of transect lines and quadrat methods in order to collect data on the relative abundance of *Warburgia ugandensis* and indicators of threat on the growth parameters (*Figure 2*). To establish the influence of human settlements on the abundance of the species as well as indicators of threat, quadrats were classified into

Figure 2: Transect layout per forest block

three different distances from the forest edge, i.e., near (50 m from the forest edge), away (350 m from forest edge), and distant (650 m from forest edge). Two transect lines were laid at a distance of 500 m apart in each forest block. Along the transect lines, quadrats and sub-quadrats were nested for the collection of data on every size-class distribution of Warburgia ugandensis. The size-class distribution refers to the mature trees, saplings, and seedlings of the plant species. The mature trees were defined as woody plants with a diameter at breast height  $\geq 2.5$ cm and a height  $\geq 1.5$  m (Eyasu *et al.*, 2020). The saplings were young woody plants with a root collar diameter < 2.5 cm and a height of 50–150 cm, while the seedlings were the woody plants with a root collar diameter < 2.5 cm and height from 1–50 cm (Atsbha et al., 2019). The mature Warburgia ugandensis tree species were identified, counted, and recorded within 10 m  $\times$  10 m quadrats. Also, within the 10 m  $\times$  10 m quadrats, all the debarked Warburgia ugandensis species were identified, counted, and recorded. Within each of the quadrat, a 5 m  $\times$  5 m sub-quadrat and a 1 m  $\times$  1 m subquadrat were laid out for the collection of data on saplings and seedlings, respectively.



Article DOI: https://doi.org/10.37284/eajfa.6.1.1044

The selected indicators of threats included the number of cow dung, the number of debarked mature trees and other indicators such as stumps, defoliated leaves, and broken twigs/branches. Data on other indicators of threats was collected in all the quadrats and sub-quadrats while enumeration of the number of cow dung was done in the 5 m  $\times$  5 m subquadrats. The identification of the distribution of cattle dung has been established to be an appropriate method to get a clear understanding of the performance of ecological processes and grazing intensity (Sheidai-Karkaj et al., 2022). Other growth parameters such as diameter at breast height (DBH) and heights of all the mature Warburgia ugandensis trees were measured and recorded. The use of growth parameters such as the diameter at breast height (DBH) and tree height (H) have been found to be commonly used measures of tree growth (Sumida et al., 2013). Diameter at breast height and heights were measured using diameter tape and a Suunto clinometer, respectively. The DBH was taken at 1.3 m height on a straight tree trunk.

## **Data Analysis**

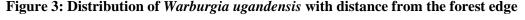
After data collection and compilation, Analysis of Variance (One Way ANOVA) was used to compute the difference in the abundance of *Warburgia ugandensis* species and indicators of threat with distance from the human settlement in the various study blocks. Similarly, the differences in diameter at breast heights and heights of the various study blocks were analysed using One Way ANOVA. Further data analysis which entailed a comparison between the variables was evaluated using the Spearman correlation coefficient using SPSS version 28.0.1 correlational techniques. The correlational analysis was done in order to establish the effect of the different grazing pressures on the abundance of saplings and seedlings as well as the effects of threats on the population of the tree species in the study block with distance from human settlement. Descriptive statistics tools that included tables and charts were used to present data. All the statistical significances were considered at 95% confidence levels.

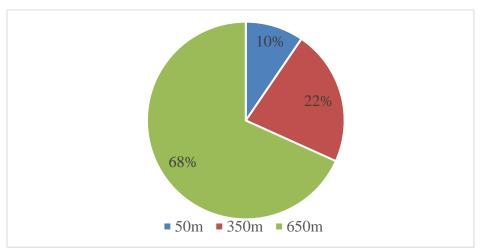
## **RESULTS AND DISCUSSIONS**

# Distribution and Conservation Status of *Warburgia ugandensis*

## Distribution

The distribution was disaggregated with respect to different distances from the forest edge. The rate of occurrence of *Warburgia ugandensis* species was highest in quadrats which were 650 m away from the forest edge at 68%, while the occurrence in quadrats at 350 m and 50 m away from the forest edge was 22% and 10%, respectively (*Figure 3*).





Article DOI: https://doi.org/10.37284/eajfa.6.1.1044

According to the Analysis of Variance (One Way ANOVA), there was a significant positive relationship between the abundance of *Warburgia* 

*ugandensis* and the distance from the forest edge (F  $_{(2.9)} = 1.44$ , p=0.028).

Distance						
	50 m		350 m		650 m	
Study block	Mature	Saplings/	Mature	Saplings/	Mature	Saplings/
	trees	Seedlings	trees	Seedlings	trees	Seedlings
Ossen	1	0	1	1	2	5
Talai	1	0	2	0	1	2
Saimo	1	0	2	0	1	2
Kabartonjo	3	0	4	4	7	23
Totals	6	0	9	5	11	32

Table 1: Abundance of Warburgia ugandensis with distance from the forest edge

The quadrats which were placed far away from human settlements had a relatively higher number of *Warburgia ugandensis* (*Table 1*). These results concur with other findings (Vuyiya *et al.*, 2014) that human settlement leads to a reduction in tree density and uneven distribution patterns of trees. Similarly, it is consistent with other studies which reported that tree density, dispersion patterns and size class distributions varied with the level of human threats in the forest, specifically less disturbed areas having more tree diversity and abundance than disturbed

areas (Glasby *et al.*, 2019; Gutiérrez & Trejo, 2022) Furthermore, other studies also show low tree recruitment and spread of species in intensely disturbed forests (Encina *et al.*, 2022; Chapagain *et al.*, 2021).

## **Relative** Abundance

There was a total of 50 tree species found growing in different forest blocks with *W. ugandensis* (*Table 2*).

No	Species name	Number	Relative abundance (%)
1	Podocarpus falcatus	31	10.13
2	Podocarpus latifolia	24	7.84
3	Vangueria madagascariensis	24	7.84
4	Warburgia ugandensis	22	7.19
5	Prunus serotine	21	6.86
6	Prunus africana	18	5.88
7	Teclea nobilis	18	5.88
8	Paveta cataractum	14	4.58
9	Paveta alveriana	13	4.25
10	Bersama abyssinica	10	3.27
11	Asparagus racemosus	10	3.27
12	Ehrectia cymosa	8	2.61
13	Polyscius kikuyuensis	8	2.61
14	Guinea guidonia	8	2.61

Table 2: The relative abundance of tree species in Katimok Forest.

7 | This work is licensed under a Creative Commons Attribution 4.0 International License.

Article DOI: https://doi.org/10.37284/eajfa.6.1.1044

No	Species name	Number	<b>Relative abundance (%)</b>
15	Euclea divinorum	7	2.29
16	Zyzgium guinea	6	1.96
17	Olea africana	5	1.63
18	Ekerbergia capense	5	1.63
19	Dombeya torrida	4	1.31
20	Garcinia burchani	4	1.31
21	Flacourtia india	3	0.98
22	Albisia coriara	3	0.98
23	Vitex keniensis	2	0.65
24	Tarchonanthus camphoratus	2	0.65
25	Camelia sinensis	2	0.65
26	Celtis africana	2	0.65
27	Heteromorpha trifoliolata	2	0.65
28	Trimeria grandifolia	2	0.65
29	Vangueria volkensii	2	0.65
30	Cordia abysinica	2	0.65
31	Vepris nobilis	2	0.65
32	Croton megalocarpus	2	0.65
33	Aethiopica olinia	2	0.65
34	Aconthera schimperi	2	0.65
35	Antiaria toxicaria	1	0.33
36	Croton urucarana	1	0.33
37	Osyris tenuifolia	1	0.33
38	Fraxinus pensilvanica	1	0.33
39	Phylocosmus africanus	1	0.33
40	Dovyalis abyssinica	1	0.33
41	Maytenus undata	1	0.33
42	Calodendrum capense	1	0.33
43	Vanguera infausta	1	0.33
44	Berberis darwanii	1	0.33
45	Ficus tonegi	1	0.33
46	Schinus mole	1	0.33
47	Pittosporum viridiflorum	1	0.33
48	Tarchonanthus camphoratus	1	0.33
49	Croton microstachus	1	0.33
50	Garania livingstonei	1	0.33
	Grand Total	306	100.00

The most prevalent species were *Podocarpus falcatus* comprising 10.13% of all the species, followed by *Podocarpus latifolia* 7.84%, *Vangueria madagascariensis*, and *Warburgia ugandensis* with 7.84% and 7.19% respectively. The study showed

that some of the trees growing alongside *Warburgia ugandensis* were relatively taller than *Warburgia ugandensis* and with a wider canopy shading *W. ugandensis* saplings and sprouts, compromising their growth and establishment.

Article DOI: https://doi.org/10.37284/eajfa.6.1.1044

### **Population Structure**

# Structure-based on DBH in Different Forest Blocks

The measurements of diameter at breast height (DBH) of identified trees in the study blocks

 Table 3: Warburgia ugandensis mean DBH

showed a huge variation. The sizes of trees varied with distance from the human settlement (*Table 3*). At 350 m and 650 m the trees were having a mean DBH of 42.09 cm and 47.89 cm, respectively. The least diameter at breast height was measured at 50m, having a mean DBH of 22.31cm.

Forest Block	50 m	350 m	650 m
Ossen	34.55	61.91	68.77
Talai	29.61	59.42	65.55
Saimo	20.74	36.47	42.32
Kabartonjo	4.32	10.56	14.93
Mean	22.31	42.09	47.89

There was a significant difference in the measurement of diameter at the breast height of Warburgia ugandensis trees and the distance from the human settlement (F  $_{(2,9)}$  =1.58, p=0.025). The finding is similar to a study in the Mt Kenya region which reported the diameter at breast height of Warburgia ugandensis ranging between 8 cm and 26 cm (Kairu et al., 2013). Equally, the result is similar to a study by Denis (2018), which found that W. ugandensis can grow up to a diameter at a breast height of 0.7 metres. Generally, previous studies show that tree growth is determined by age and conditions of growth such as geological characteristics, climatic variables and human activities, among others (Zhang et al., 2016; Fan et al., 2020). Since all the study blocks experienced

 Table 4: Warburgia ugandensis mean heights

similar weather patterns and geological characteristics, the variation in DBH can be attributed to the age of trees and varying levels of human or livestock disturbances at different distances.

# Warburgia ugandensis Height in Different Forest Blocks

There was a huge variation in the mean heights of *Warburgia ugandensis* and distance from human settlements. The tallest tree heights were recorded at 350 m and 650 m, having a mean height of 13.97 m and 18.60 m, respectively. At 50 m shorter trees heights were recorded, registering a mean height of 9.13 m (*Table 4*).

Forest Block	50 m	350 m	650 m
	Mean heights o	of trees at different lengths f	from the forest boundary
Ossen	7.41	8.63	13.32
Talai	6.64	10.39	21.75
Saimo	11.46	12.98	19.73
Kabartonjo	9.77	17.60	20.71
Mean	9.13	13.97	18.60

Article DOI: https://doi.org/10.37284/eajfa.6.1.1044

There was a significant difference in the heights of the tree species and distance from human settlements (F  $_{(2, 9)}$  = 9.04, p= 0.007). The results are consistent with previous studies (Anne et al., 2014) that the tree species can grow from a height of 5-30 m tall and with another that observed growth from 4.5 m to 40 m in height (Denis et al., 2018). However, the variation in heights in different blocks can be attributed to age and different extent of human or livestock disturbances since all blocks experienced relatively similar weather patterns, soil characteristics and rainfall patterns. The difference in the height of the tree species could be partly explained by degradation in the form of illegal logging of tall and big trees, which has undoubtedly affected the structure near human settlements. This is in line with the study by Bentsi (2022) that found that basal area, height and diversity of tree species

**Table 5: Mean Debarking and Mature trees** 

are influenced by the tree age and human anthropogenic activities.

# Threats on Relative Abundance of *Warburgia* ugandensis

# The Relation of Debarked to Mature Trees and Distance from Settlements

The findings revealed that there is a significant difference in the number of debarked trees and distance from the forest edge (F  $_{(2, 9)} = 3.5$ , p= 0.008). Hosea (2020) found that debarking decreases with an increase in distance from human settlements. Furthermore, previous studies (Musila *et al.*, 2014) have cited continued human encroachment in the forest to extract bark for use in traditional medical treatments, especially in areas where the important plant resource is close to human settlements.

Distance	Debark	Debarked trees			Mature trees		
	Mean	<b>Standard Deviation</b>	Max	Mean	<b>Standard Deviation</b>	Max	
50 m	1	0	1	1.5	1	3	
350 m	0.75	0.25	1	2.25	1.58	4	
650 m	0.25	0.25	1	2.75	8.25	7	

The correlation results of debarking and mature trees indicated a significant relationship between the variables (r = 0.95; df =2, p=0.019). We therefore reject the null hypothesis that all the population means are equal. The results showed that the number of mature trees drops when the levels of debarking are relatively higher. Conversely, when the magnitude of debarking becomes comparatively lower, the abundance of mature trees rises. The finding is consistent with previous studies which indicated that debarking makes trees susceptible to infestation by insects, decay of stem and subsequent death (Nndwammbi et al., 2018). Debarking interferes with the exchange of materials leading to the eventual death of the trees (Beltrán et al., 2021). Bark harvesting can have a highly negative impact on tree species as it alters the structure, reproduction and physiological continuity of mature plants, thus threatening their survival (Beltrán *et al.*, 2021). Besides, recovery patterns and survival of trees after debarking are dependent on the intensity of debarking, season of debarking, and the size of the trees (Nndwammbi *et al.*, 2018). Destructive harvesting practices such as the full-ring barking of medicinal plant species have led to the drastic decline of the population of these plants of socioeconomic importance (Guedje *et al.*, 2016).

# Relationship between Cow Dung Presence and Seedlings/Saplings

The finding revealed that there is a significant difference between the number of cow dung with distance from the forest edge (F<sub>(2,9)</sub> = 3.79, P=0.04). The quadrats near the forest edge had a

Article DOI: https://doi.org/10.37284/eajfa.6.1.1044

comparatively higher number of cow dung. The results are consistent with another study (Jamil *et al.*, 2022) which showed livestock grazing intensity being higher closer to human settlement than in locations far away from human settlement.

Likewise, another study (Tyrrell *et al.*, 2017) showed that livestock frequently grazes at the edge of conservation areas as opposed to deep inside. Moreover, a comparison between mean cow dung and seedlings/saplings was made (*Table 6*).

Distance	Cow dung			Sapling	Saplings/seedlings		
	Mean	Std Dev.	Max	Mean	Std Dev.	Max	
50 m	6.75	4.25	9	0	0	0	
350 m	4.25	24.25	9	1.25	3.58	4	
650 m	0.5	0.33	1	8	102	23	

Table 6: Mean cow dung and seedlings/saplings

The results indicated a significant relationship between the presence of cow dung and mean saplings/seedlings (r=0.96; df=2, p=0.017). We therefore reject the null hypothesis that all the population means are equal. This implied that the number of saplings and seedlings increased with the declining presence of cow dung since livestock either browse or trample on them. This study (Yedidya Ratovonamana & Ganzhorn, 2013) indicated that livestock grazing in a forest degrades the ecosystem by altering the floristic composition and other research. Roberts et al. (2021) have also shown that seedlings and saplings are mostly damaged by trampling and grazing. In addition, overgrazing adversely affects the composition of the plant population and reduces their capacity to regenerate (Abdelsalam, 2021). The unregulated and prolonged periods of grazing in forests cause excessive trampling and often at times result in alien weeds and grasses (Schieltz & Rubenstein, 2016).

# Other Indicators of the Threat and Abundance of *Warburgia ugandensis*

Other indicators of threat studied included stumps, defoliated leaves, and broken twigs/branches. The study found that there is a significant difference between other indicators of threats and the abundance of Warburgia ugandensis at a distance from the forest edge. (F  $_{(2,9)} = 0.728$ ; p=0.05). Sites closer to human settlements had a relatively more number of other indicators of threats. The study corroborates with other findings (Vuyiya et al., 2014), which showed a different extent of human disturbances (illegal logging, charcoal burning) on tree species at a distance from human settlement. Furthermore, during logging activities in forests, the felled trees may injure neighbouring trees or fall on smaller trees causing damage (Tavankar & Bodaghi, 2011). Additionally, the relationship between other indicators of threats and Warburgia ugandensis was established. The relation between other indicators of threat and abundance of Warburgia ugandensis in the different quadrats is shown below (Table 7).

Distance	Other i	indicators		Mature	Mature trees/Saplings/seedling	
	Mean	Std Dev	Max	Mean	Std Dev	Max
50 m	6.75	4.25	9	1.5	1	3
350 m	4.25	24.25	9	3.5	9	8
650 m	0.5	0.33	1	9.75	168.25	30

11 | This work is licensed under a Creative Commons Attribution 4.0 International License.

Article DOI: https://doi.org/10.37284/eajfa.6.1.1044

Pearson's correlation analysis revealed a significant relationship between other indicators of threat and abundance of Warburgia ugandensis species (r =0.97; df=2, p=0.015). We therefore reject the null hypothesis that all the population means are equal. The results revealed that the Warburgia ugandensis population was higher in quadrats far from human settlements. On the contrary, the counts of other indicators of threats where fewer as human settlements from the study site becomes distant. The finding is similar to a study by Boyd (2013), which showed that the risk of pest and disease introduction has changed over time, with rising occurrence of genetic re-assortment leading to novel disease threats and the potential role of climate change that negatively affects plant population. Another study cited that the increased prevalence of non-native pests and diseases adds to the challenges of treebased landscapes already burdened by native pests and diseases (Graziosi et al., 2020). Generally, alteration in the abundance of species is influenced by many factors, although anthropogenic activities (indicated by stumps, broken branches/twigs) are the most prominent, negatively affecting the population of the tree species (Singh et al., 2022).

# CONCLUSION

There was a clear variation in the abundance of Warburgia ugandensis. The abundance of Warburgia ugandensis increased towards the core of the forest. Contrary to the increasing abundance of Warburgia ugandensis, the number of debarked trees, the presence of cow dung and other indicators of threat decreased from the forest edge to the core. This indicated that human-induced activities from communities living adjacent to the forest and unmanaged livestock grazing in the forest were reduced with distance into the forest. This meant that the threats affecting the growth of Warburgia ugandensis declined from the forest fringes to the core and correspondingly, the abundance of Warburgia ugandensis increased with distance from human settlement. Therefore, due to the threats posed by human encroachment and uncontrolled grazing activities to *Warburgia ugandensis* in the forest, the species should be protected and monitored by the Kenya Forest Service (KFS). Furthermore, it is imperative to map out the distribution of *Warburgia ugandensis* in the whole country to establish abundance and draw a national conservation and management plan for the species.

# ACKNOWLEDGMENTS

We are grateful to Kenya Forestry Research Institute- Baringo Forestry Research Sub-Centre for the financial support during field data collection. Much appreciation goes to Samora Salim, Peter Koech who assisted during the data collection exercise and communities who made the data collection exercise a success with nothing in return.

## **Conflict of Interest**

There were no declared conflicts of interest.

# REFERENCES

- Abdelsalam, M. I. (2021). Effects of Overgrazing on Rangeland Resources in Semi-Arid Areas and Rangel and Management: A review Article. *Agrica*, 10(2), 144–151. https://doi.org/10.595 8/2394-448x.2021.00022.5
- Abuto, J., Muchugi, A., & Machocho, A. (2018). Diversity in the Phytochemical Profiles of Warburgia ugandensis Sprague from Different Populations across the Kenyan Rift Valley Diversity in the Phytochemical Profiles of Warburgia ugandensis Sprague from Different Populations across the Kenyan Rift Vall. 3(May).
- Anne, K., Nathan, G., James, K., & Roeland, K. (2014). Environmental factors influencing structure and distribution of east African green heart (*Warburgia ugandensis* Sprague) in Mt. Kenya Forest. *International Journal of Biodiversity and Conservation*, 6(6), 452–458. https://doi.org/10.5897/ijbc2012.141

Article DOI: https://doi.org/10.37284/eajfa.6.1.1044

- Atsbha, T., Desta, A. B., & Zewdu, T. (2019).
  Woody species diversity, population structure, and regeneration status in the Gra-Kahsu natural vegetation, southern Tigray of Ethiopia. *Heliyon, September 2018*, e01120. https://doi.org/10.1016/j.heliyon.2019.e01120
- Beltrán-Rodríguez, L., Valdez-Hernández, J. I., Saynes-Vásquez, A., Blancas, J., Sierra-Huelsz, J. A., Cristians, S., Martínez-Ballesté, A., Romero-Manzanares, A., Luna-Cavazos, M., de la Rosa, M. A. B., Pineda-Herrera, E., Maldonado-Almanza, B., Ángeles-Pérez, G., Ticktin, T., & Bye, R. (2021). Sustaining medicinal barks: Survival and bark regeneration of amphipterygium adstringens (Anacardiaceae), а tropical tree under experimental debarking. *Sustainability* (Switzerland), 13(5), 1–19. https://doi.org/10.3390/su13052860
- Bentsi-Enchill, F., Damptey, F. G., Pappoe, A. N.
  M., Ekumah, B., & Akotoye, H. K. (2022).
  Impact of anthropogenic disturbance on tree species diversity, vegetation structure and carbon storage potential in an upland evergreen forest of Ghana, West Africa. *Trees, Forests and People*, 8(March), 100238. https://doi.org/10.1016/j.tfp.2022.100238
- Boyd, I. L., Freer-Smith, P. H., Gilligan, C. A., & Godfray, H. C. J. (2013). The consequence of tree pests and diseases for ecosystem services. In *Science* (Vol. 342, Issue 6160). https://doi.org/10.1126/science.1235773
- Chapagain, U., Chapagain, B. P., Nepal, S., & Manthey, M. (2021). Impact of Disturbances on Species Diversity and Regeneration of Nepalese Sal (Shorea robusta) Forests Managed under Different Management Regimes. *Earth*, 2(4), 826–844. https://doi.org/10.3390/earth2040049
- Centeri, C. (2022). Effects of Grazing on Water Erosion, Compaction and Infiltration on

Grasslands. *Hydrology*, *9*(2). https://doi.org/10.3390/hydrology9020034

- Denis, O., Richarh, K., Motlalepula, G. M., & Youngmin, K. (2018a). A review on the botanical aspects, phytochemical contents and pharmacological activities of *Warburgia* ugandensis. Journal of Medicinal Plants Research, 12(27), 448–455. https://doi.org/10.5897/jmpr2018.6626
- Denis, O., Richarh, K., Motlalepula, G. M., & Youngmin, K. (2018b). A review on the botanical aspects, phytochemical contents and pharmacological activities of *Warburgia* ugandensis. Journal of Medicinal Plants Research, 12(27), 448–455. https://doi.org/10.5897/jmpr2018.6626
- Ednah, C. K., Jackson, J. K., & Charles, W. R. (2018). Analysis of spatial variability in rainfall trends in Baringo County, Kenya. *African Journal of Environmental Science and Technology*, 12(9), 296–304. https://doi.org/10.5897/ajest2016.2214
- Encina-Domínguez, J. A., Estrada-Castillón, E., Mellado, M., González-Montelongo, C., & Arévalo, J. R. (2022). Livestock Grazing Impact on Species Composition and Richness Understory of the Pinus cembroides Zucc. Forest in Northeastern Mexico. *Forests*, *13*(7), 1–16. https://doi.org/10.3390/f13071113
- Eyasu, G., Tolera, M., & Negash, M. (2020). Woody species composition, structure, and diversity of homegarden agroforestry systems in southern Tigray, Northern Ethiopia. *Heliyon*, *6*(12), e05500. https://doi.org/10.1016/j.heliyo n.2020.e05500
- Fan, K., Ai, X., Yao, L., Huang, J., Xu, Y., Lu, X., Ding, Y., & Zang, R. (2020). Do climate and human disturbance determine the sizes of endangered Metasequoia glyptostroboides trees in their native range? *Global Ecology and*

Article DOI: https://doi.org/10.37284/eajfa.6.1.1044

*Conservation*, *21*, e00850. https://doi.org/10.1016/j.gecco.2019.e00850

- Gauthier, N. W., Fountain, W. E., & Missun, T. (2015). Tree wounds: Invitations to wood decay fungi. *Plant Pathology Fact Sheet*, 7. https://plantpathology.ca.uky.edu/files/ppfs-orw-01.pdf
- Glasby, M. J., Russell, M. B., & Domke, G. M. (2019). Analysing the impacts of forest disturbance on individual tree diameter increment across the US Lake States. *Environmental Monitoring and Assessment*, 191(2). https://doi.org/10.1007/s10661-019-7187-8
- Graziosi, I., Tembo, M., Kuate, J., & Muchugi, A. (2020). Pests and diseases of trees in Africa: A growing continental emergency. In *Plants People Planet* (Vol. 2, Issue 1, pp. 14–28).
  Blackwell Publishing Ltd. https://doi.org/10.1002/ppp3.31
- Guedje, N. M., Tchamou, N., & Lejoly, J. (2016).
  Tree response to bark harvest: the case of a medicinal species, *Garcinia lucida*, as source of raw materials for plant-based drug development. *Journal of Applied Biosciences*, 99(1), 9476. https://doi.org/10.4314/jab.v99i1. 13
- Gutiérrez, E., & Trejo, I. (2022). Tree and shrub recruitment under environmental disturbances in temperate forests in the south of Mexico. *Botanical Studies*, 63(1). https://doi.org/10.1186/s40529-022-00341-0
- Hosea, K. M. (2020). Human Use of Forest Trees and Its Impact on Tree Diversity and Abundance in Chemususu Forest, Baringo County, Kenya.
- Hosonuma, N., Herold, M., De Sy, V., De Fries, R.S., Brockhaus, M., Verchot, L., Angelsen, A., & Romijn, E. (2012). An assessment of

deforestation and forest degradation drivers in developing countries. In *Environmental Research Letters* (Vol. 7, Issue 4). Institute of Physics Publishing. https://doi.org/10.1088/17 48-9326/7/4/044009

- Jamil, A., Zubair, M., Manzoor, S. A., Muhammad, M. W., Yasin, G., Rahman, S. U., Alzain, M. N., Alqarawi, A. A., & Abd\_Allah, E. F. (2022). Impact of Human Settlements on Diversity of Range Vegetation. *Sustainability (Switzerland)*, *14*(1), 1–15. https://doi.org/10.3390/su140105 19
- Jebiwott, A., Ogendi, G. M., Makindi, S. M., & Esilaba, M. O. (2020). Forest Cover Change and Its Impacts on Ecosystem Services in Katimok Forest Reserve, Baringo County, Kenya. *Handbook of Climate Change Resilience*, 515– 536. https://doi.org/10.1007/978-3-319-93336-8\_155
- Jebiwott A, Ogendi GM, Makindi SM, & Esilaba MO. (2016). Drivers of Forest Cover Change and Indicators of Climate Change in Katimok Forest Reserve. In *Imperial Journal of Interdisciplinary Research (IJIR* (Vol. 2, Issue 11).
- Kairu, A., Gichuki, N., Kanya, J., & Kindt, R. (2013). Disappearing medicinal plants in mt. Kenya forests, Kenya: a case study of east african green heart (*Warburgia ugandensis* sprague). *Top Class Journal of Herbal Medicine*, 2(7), 159–165.
- Khuc, V. Q. (2021). Primary data survey: a step-bystep procedure for researchers in social sciences and humanities. *OSF Preprints Qpa9t*, Center for Open Science. https://doi.org/10.31219/osf. io/qpa9t
- Kikoti, I. A., & Mligo, C. (2015). Impacts of livestock grazing on plant species composition in montane forests on the northern slope of Mount Kilimanjaro, Tanzania. *International*

Article DOI: https://doi.org/10.37284/eajfa.6.1.1044

Journal of Biodiversity Science, Ecosystem Services and Management, 11(2), 114–127. https://doi.org/10.1080/21513732.2015.103117 9

- Maobe, M. A. G., Gitu, L., Gatebe, E., & Rotich, H. (2013). Physical Evaluation of Selected Eight Medicinal Herbs Used for the Treatment of Diabetes. Malaria and Pneum Fire View preparedness project Wastewater View treatment project. https://doi.org/10.5829/idosi.ejas.2013.5.2.651 34
- Maroyi, A. (2014). The genus Warburgia: A review of its traditional uses and pharmacology. *Pharmaceutical Biology*, 52(3), 378–391. https://doi.org/10.3109/13880209.2013.837935
- Marrelli, M. (2021). Medicinal plants. In *Plants* (Vol. 10, Issue 7). MDPI. https://doi.org/10.3390/plants10071355
- Mohammed, I., Dompreh, D., Duah-Gyamfi, A., Brobbey, L. K., & Boakye, E. A. (2022). Postexploitation bark recovery rates of some medicinal tree species in Ghana. *Trees, Forests and People*, 8. https://doi.org/10.1016/j.tfp.2022.100268
- Muchugi, A., Kindt, R., Muluvi, G. M., Muge, E., Kipruto, H., & Jamnadass, R. H. (2012).
  Genetic Variation of Kenyan Populations of Warburgia ugandensis, an Important East African Highlands Medicinal Tree Species. Journal of Life Sciences, 4(2), 97–105. https://doi.org/10.1080/09751270.2012.118852 01
- Musila, W., Kisangau, D., & Muema, J. (2014). Conservation Status and Use of Medicinal Plants by Traditional Medical Practitioners in Machakos District, Kenya.
- Nndwammbi, M., Ligavha-Mbelengwa, M. H., Anokwuru, C. P., & Ramaite, I. D. I. (2018).

The effects of seasonal debarking on physical structure, polyphenolic content and antibacterial and antioxidant activities of Sclerocarya birrea in the Nylsvley nature reserve. *South African Journal of Botany*, *118*(June), 138–143. https://doi.org/10.1016/j.sajb.2018.06.018

- Painuli, S., Semwal, P., Cruz-Martins, N., & Bachheti, R. K. (2021). Medicinal Plants of Himalayan Forests. In *Non-Timber Forest Products* (pp. 175–212). Springer International Publishing. https://doi.org/10.1007/978-3-030-73077-2\_8
- Roberts, N. J., Zhang, Y., Convery, I., Liang, X., Smith, D., & Jiang, G. (2021). Cattle Grazing Effects on Vegetation and Wild Ungulates in the Forest Ecosystem of a National Park in Northeastern China. *Frontiers in Ecology and Evolution*, 9. https://doi.org/10.3389/fevo.2021 .680367
- Schieltz, J. M., & Rubenstein, D. I. (2016). Evidence-based review: Positive versus negative effects of livestock grazing on wildlife. What do we really know? In *Environmental Research Letters* (Vol. 11, Issue 11). Institute of Physics Publishing. https://doi.org/10.1088/1748-9326/11/11/113003
- Sheidai-Karkaj, E., Haghiyan, I., Mofidi-Chelan, M., Sharifian-Bahreman, A., & Siroosi, H. (2022). Determining and comparing grazing zones based on animals' dung in semi-steppe rangelands: The case of North Iran. *Journal of the Saudi Society of Agricultural Sciences*, 21(3), 180–186. https://doi.org/10.1016/j.jssas .2021.08.002
- Singh, P. K., Prajapati, S. K., Sunita, K., & Chaturvedi, R. K. (2022). Disturbance Induced Changes in Diversity of Medicinal Plants in a Dry Tropical Forest of India. *Frontiers in*

Article DOI: https://doi.org/10.37284/eajfa.6.1.1044

*Forests and Global Change*, 4. https://doi.org/10.3389/ffgc.2021.718930

- Sumida, A., Miyaura, T., & Torii, H. (2013). Relationships of tree height and diameter at breast height revisited: Analyses of stem growth using 20-year data of an even-aged Chamaecyparis obtusa stand. *Tree Physiology*, 33(1), 106–118. https://doi.org/10.1093/treeph ys/tps127
- Tavankar, F., & Bodaghi, A. I. (2011). Logging damages on residual trees during ground-based skidding system in the Caspian forests of Iran Healing rate of logging wounds on trees View project Logging damages on residual trees during ground-based skidding system in the Caspian forests of Iran. https://www.researchgate.net/publication/2285 33130
- Teague, R., & Barnes, M. (2017). Grazing management that regenerates ecosystem function and grazingland livelihoods. In *African Journal of Range and Forage Science* (Vol. 34, Issue 2, pp. 77–86). Taylor and Francis Ltd. https://doi.org/10.2989/10220119.2017.133470 6
- Tyrrell, P., Russell, S., & Western, D. (2017).
  Seasonal movements of wildlife and livestock in a heterogenous pastoral landscape: Implications for coexistence and communitybased conservation. *Global Ecology and Conservation*, 12, 59–72. https://doi.org/10.1016/j.gecco.2017.08.006
- Vuyiya, E., Konje, M., Tsingalia, H., Obiet, L., Kigen, C., Wamalwa, S., & Nyongesa, H. (2014). The impacts of human activities on tree species richness and diversity in Kakamega Forest, Western Kenya. *International Journal* of Biodiversity and Conservation, 6(6), 428– 435. https://doi.org/10.5897/ijbc2014.0711

- Wang, S. Q. (2020). Genetic diversity and population structure of the endangered species Paeonia decomposita endemic to China and implications for its conservation. *BMC Plant Biology*, 20(1), 1–14. https://doi.org/10.1186/s12870-020-02682-z
- Williams, V. L., Victor, J. E., & Crouch, N. R. (2013). Red Listed medicinal plants of South Africa: Status, trends, and assessment challenges. *South African Journal of Botany*, 86, 23–35. https://doi.org/10.1016/j.sajb.2013. 01.006
- Yedidya Ratovonamana, R., & Ganzhorn, J. U. (2013). Impact of livestock grazing on forest structure, plant species composition and biomass in Southwestern Madagascar SuLaMa project View project Promoting community capacity for biodiversity monitoring in southwestern Madagascar View project. https://www.researchgate.net/publication/2835 14004
- Zhang, Z., Papaik, M. J., Wang, X., Hao, Z., Ye, J., Lin, F., & Yuan, Z. (2016). The effect of tree size, neighborhood competition and environment on tree growth in an old-growth temperate forest. *Journal of Plant Ecology*, *10*(6), 970–980. https://doi.org/10.1093/jpe/rtw126